# Corridor 219-220

Reliance Corridor

# Corridor Purpose and Rationale

The short corridor provides a pathway for energy transport in southern Wyoming. Input regarding alignment from the National Grid, Rocky Mountain Area Transmission Study, and Western Utility Group during the WWEC PEIS suggested following this route. There are no major pending ROWs for transmission line or pipeline projects within the corridor at this time.

#### **Corridor location:**

Wyoming (Sweetwater Co.) BLM: Rock Springs Field Office Regional Review Region: Region 4

### Corridor width, length:

Width 3,500 ft 3 miles of designated corridor 6 miles of posted route, including gaps

### Designated Use:

• corridor is electric only

Corridor of concern (N)

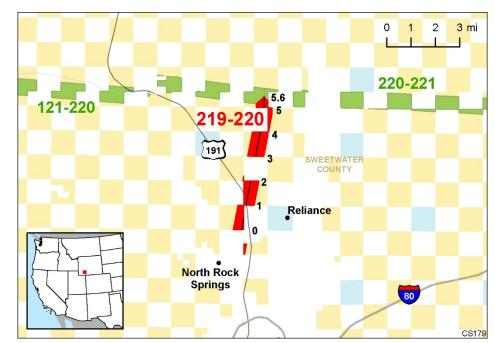


Figure 1. Corridor 219-220

### Corridor history:

- Locally designated prior to 2009 (N)
- Existing infrastructure (Y)
  - A 230-kV transmission line extends the full length of the corridor
- Energy potential near the corridor (Y)
- 3 substations are within 5 mi
- Corridor changes since 2009 (N)

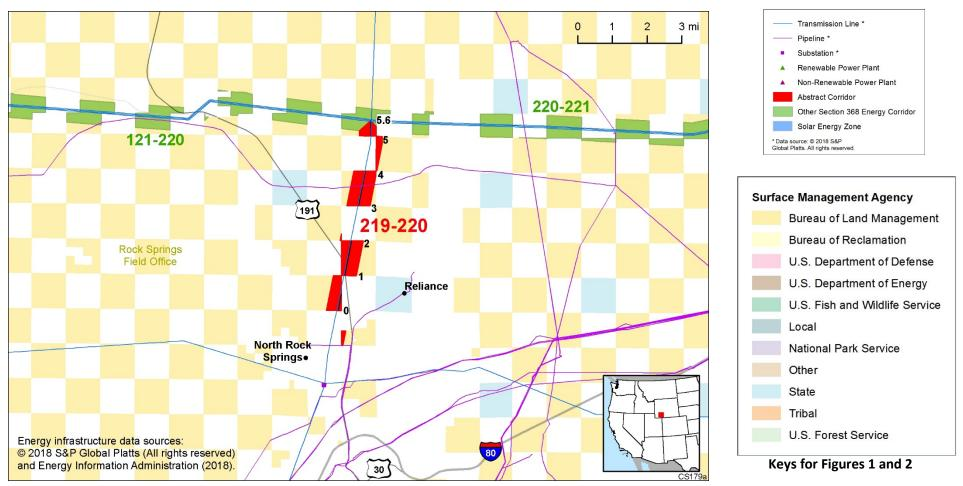


Figure 2. Corridor 219-220 and nearby electric transmission lines and pipelines

# Conflict Map Analysis

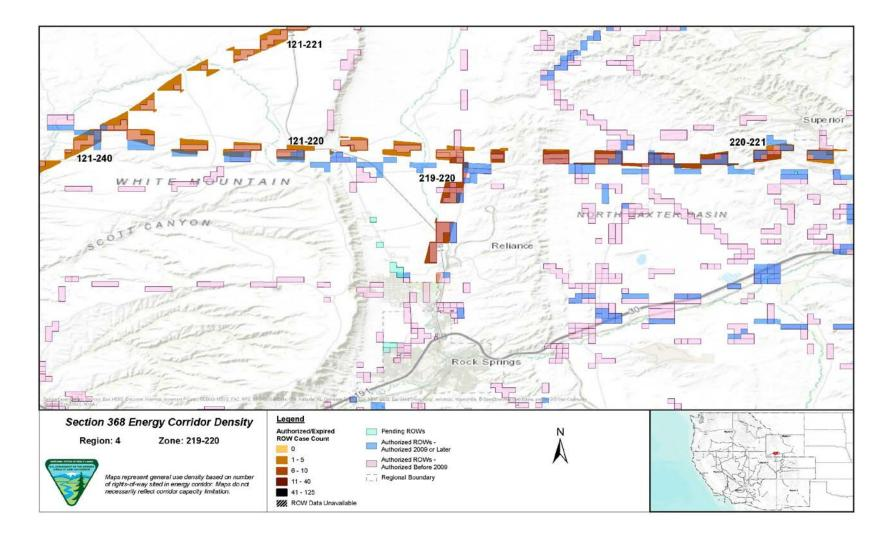


Figure 3. Map of Conflict Areas in Vicinity of Corridor 219-220

Figure 3 reflects a comprehensive resource conflict assessment developed to enable the Agencies and stakeholders to visualize a corridor's proximity to environmentally sensitive areas and to evaluate options for routes with lower potential conflict. The potential conflict assessment (low, medium, high) shown in the figure is based on <u>criteria</u> found on the WWEC Information Center at

www.corridoreis.anl.gov. To meet the intent of the Energy Policy Act and the Settlement Agreement siting principles, corridors may be located in areas where there is potentially high resource conflict; however, where feasible, opportunity for corridor revisions should be identified in areas with potentially lower conflict.

Visit the 368 Mapper for a full view of the potential conflict map (<u>https://bogi.evs.anl.gov/section368/portal/</u>)



### Figure 4. Corridor 219-220, Corridor Density Map

Figure 4 shows the density of energy use to assist in evaluating corridor utility. ROWs granted prior to the corridor designation (2009) are shown in pink; ROWs granted after corridor designation are shown in blue; and pending ROWs under current review for approval are shown in turquoise. Note the ROW density shown for the corridor is only a snapshot that does not fully illustrate remaining corridor capacity. Not all ROWs have GIS data at the time this abstract was developed. BLM and USFS are currently improving their ROW GIS databases and anticipate more complete data in the near future.

## Corridor Review Table

Designated energy corridors are areas of land prioritized for energy transmission infrastructure and are intended to be predominantly managed for multiple energy transmission infrastructure lines. Other compatible uses are allowable as specified or practicable. Resource management goals and objectives should be compatible with the desired future conditions (i.e., responsible linear infrastructure development of the corridor with minimal impacts) of the energy transmission corridor. Land management objectives that do not align with desired future conditions should be avoided. The table below identifies serious concerns or issues and presents potential resolution options to better meet corridor siting principles.

The preliminary information below is provided to facilitate further discussion and input prior to developing potential revisions, deletions, or additions.

CORRIDOR 219-220 REVIEW			
POTENTIAL COMPATIBILITY ISSUES or CONCERNS TO EXAMINE	MILEPOST (MP) <sup>1</sup>	STAKEHOLDER INPUT and OTHER RELEVANT INFORMATION	POTENTIAL RESOLUTIONS BASED ON SITING PRINCIPLE ANALYSIS <sup>2</sup>
BLM Jurisdiction: Rock Springs Field Office Agency Land Use Plan: Green River RMP (1997)			
Other than the GRSG GHMA intersection described below, no issues related to resource intersections with the corridor in the Rock Springs FO have been identified.			
BLM Jurisdiction: Rock Springs Field Office Agency Land Use Plan: Wyoming GRSG ROD and ARMPA – March 2019			
GRSG GHMA and the corridor intersect - The 2019 ROD/ARMPA indicates that collocating new infrastructure within existing ROWs and maintaining and upgrading ROWs is preferred over the creation of new ROWs or the construction of new facilities in all management areas. Existing designated corridors, including Section 368 energy corridors, will remain open in all habitat management areas.	MP 0 to MP 5 (entire corridor)	RFI comment: use full mitigation hierarchy to avoid, minimize, and compensate for impacts within four miles of important GRSG breeding areas.	The location appears to best meet the siting principles because collocation is preferred and the corridor is collocated with existing transmission lines. The GHMA encompasses a broad area surrounding the corridor which cannot be avoided.

<sup>1</sup> Mileposts are rounded to the nearest mile.

<sup>2</sup> Siting Principles include: Corridors are thoughtfully sited to provide maximum utility and minimum impact on the environment; Corridors promote efficient use of landscape for necessary development; Appropriate and acceptable uses are defined for specific corridors; and Corridors provide connectivity to renewable energy generation to the maximum extent possible, while also considering other generation, in order to balance the renewable sources and to ensure the safety and reliability of electricity transmission. Projects proposed in the corridor would be reviewed during their ROW application review process and would adhere to Federal laws, regulations, and policy.

### Additional Compatibility Concerns

No additional concerns have been identified for Corridor 219-220.

# Abstract Acronyms and Abbreviations

ARMPA = Approved Resource Management Plan Amendment; BLM = Bureau of Land Management; FO = field office; GHMA = general habitat management area; GIS = geographic information system; GRSG = Greater Sage-grouse; MP = milepost; PEIS = Programmatic Environmental Impact Statement; RFI = request for information; RMP = resource management plan; ROD = Record of Decision; ROW = right-of-way; USFS = U.S. Forest Service; WWEC = West-wide Energy Corridor.